


#### GEOGRAPHY

Paper 1 Core Physical Geography INSERT 9696/11 October/November 2019

1 hour 30 minutes



### READ THESE INSTRUCTIONS FIRST

This Insert contains all the resources referred to in the questions.

This document consists of 4 printed pages.

[Turn over

# Fig. 1.1 for Question 1

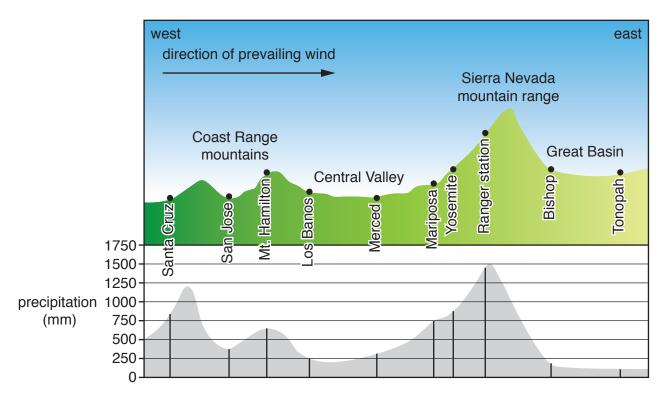
## A braided river channel in South Island, New Zealand

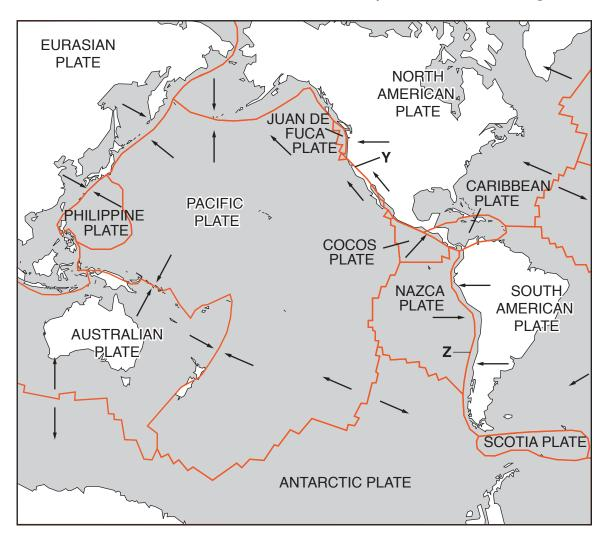


## Fig. 2.1 for Question 2

3

## A cross-section of relief and average annual precipitation amounts along a transect through western USA





Distribution and movement of the main tectonic plates in the Pacific Region

4

Fig. 3.1 for Question 3

Key

direction of plate movement

Permission to reproduce items where third-party owned material protected by copyright is included has been sought and cleared where possible. Every reasonable effort has been made by the publisher (UCLES) to trace copyright holders, but if any items requiring clearance have unwittingly been included, the publisher will be pleased to make amends at the earliest possible opportunity.

To avoid the issue of disclosure of answer-related information to candidates, all copyright acknowledgements are reproduced online in the Cambridge Assessment International Education Copyright Acknowledgements Booklet. This is produced for each series of examinations and is freely available to download at www.cambridgeinternational.org after the live examination series.

Cambridge Assessment International Education is part of the Cambridge Assessment Group. Cambridge Assessment is the brand name of the University of Cambridge Local Examinations Syndicate (UCLES), which itself is a department of the University of Cambridge.

© UCLES 2019

9696/11/INSERT/O/N/19